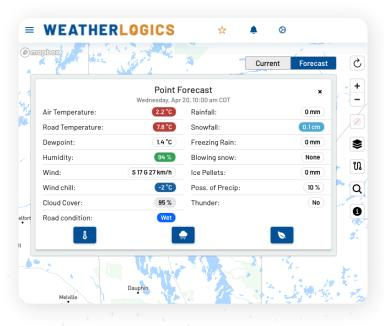


THE TECHNOLOGY

Weatherlogics uses the latest advances in artificial intelligence to provide future predictions of road conditions. This technology allows the transportation industry to manage the impacts of adverse weather conditions. Our data allows you to improve driver safety, reduce weather delays, and conform with weather-dependent regulations. While you can't control the weather, with Weatherlogics you can plan for it.



as both a desktop and mobile app, allowing dispatchers and drivers to access the latest weather information.



IMPROVE SAFETY

Our platform can be used to alert drivers about the road ahead before they encounter dangerous weather. This can help to reduce accidents, improving driver safety.



REDUCE DELAYS

By knowing road weather conditions in advance, weather-optimized routes can be selected, reducing delays.



REGULATIONS

Many jurisdictions do not allow longcombination vehicles (LCVs) to operate under high wind speeds and poor weather conditions. Using advanced weather information, loads can be planned to conform with these regulations.



GET THE APP

Weatherlogics is available for desktop, iOS, and Android devices. Dispatchers can use the desktop version in the office and drivers can access weather data on the road using the mobile app.

Weatherlogics Inc has brought its reputation for precise and accurate forecasts to road weather. Weatherlogics allows the transportation industry to access advanced weather intelligence, derived from proprietary artificial intelligence algorithms.

To get started with this advanced platform today, activate your free trial (see reverse for details).

CURRENT WEATHER



Thousands of live highway cameras across Canada and the United States.



Live government-reported road conditions and closures across Canada and the United States.



Live weather radar imagery for Canada and the United States, including playback of past data.



Crowd-sourced weather reports which show the weather conditions that drivers are experiencing.

FORECAST WEATHER



Hourly future road and weather predictions up to 120-hrs out.



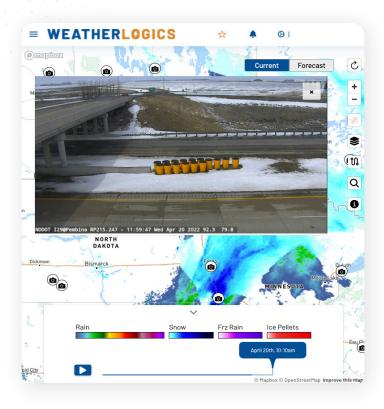
Point-and-click for forecasts anywhere on the map in Canada and the United States.



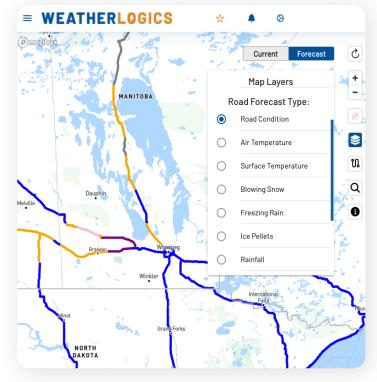
Chart displays of future weather conditions at any point location in Canada or the United States.



Driver reporting feature which allows the user to report the road and weather they are experiencing.



View the road conditions map, radar and cameras



View different road forecast types

PLATFORMS

Weatherlogics is available for desktop and mobile to benefit both drivers and dispatchers.



Dispatchers can use Weatherlogics to manage delays and plan weather-sensitive loads such as long-combination vehicles (LCVs).



Drivers can use the mobile app to get current and forecast weather, so they can always know the road ahead.

FREE Contact us today to TRIAL activate your trial!



